



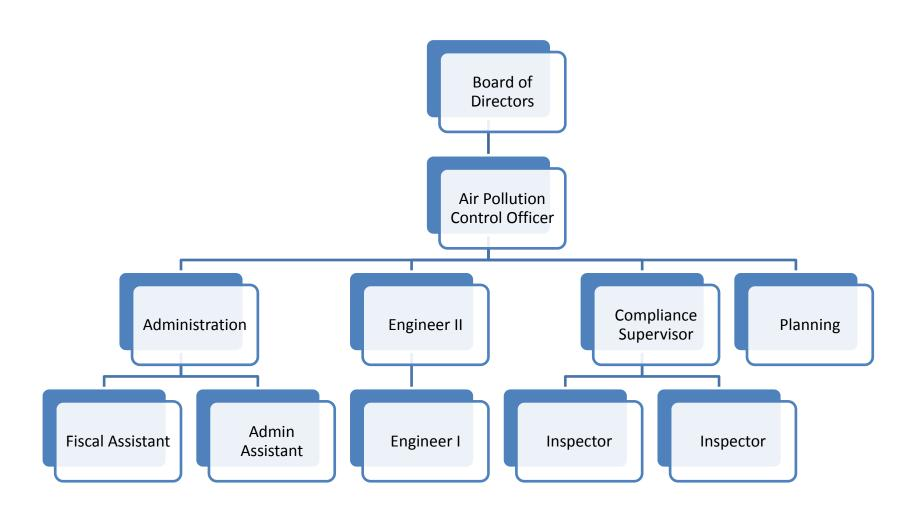
FRAQMD Office @ 541 Washington Street Yuba City



Monitoring Station – Almond Street Yuba City



Monitoring Station – South Butte



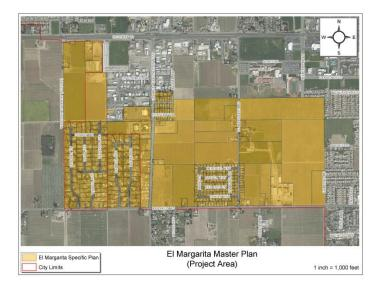


California Environmental Protection Agency





Air Quality Planner







Air Quality Engineers/Compliance Staff

Engineers write the permits; Compliance enforces them



Gasoline Dispensing Facilities









Coatings, Solvents











Agricultural Processing









Combustion – Boilers, Ovens, Heaters









Particulate Control – Baghouses, Cyclones









Outdoor Burning









Unexpected Challenges



Kirk Barron/Appeal-Democrat

Shanghai Bend Fire

A crew from Yuba City Fire Department keeps an eye on a smoldering fire that began Wednesday evening at Shanghai Bend in south Yuba City Thursday, Aug. 11, 2016.

2011 Fukushima Daiichi Nuclear Plant




2017 Oroville Dam Repairs and Naturally Occurring Asbestos



Lots of Challenges Ahead...







Shop for portable a ... on Google Sponsored @





Free shipping



RAE Systems MiniRAE 3000 .. \$567.00 \$3,960.00 FLW Instruments.. Instrumart

Air Mentor PRO A 6-in-1 Indoor Air \$199.99 Amazon.com Free shipping





10

TSI Velocicalc Air OMEGA I Velocity Meter . Handheld \$1.075.50 \$465.00 FLW Instruments.. OMEGA Engine.. Fluke 62 MAX Compact ... \$99.99 Cole-Parmer Special offer









33,441

231,065

12.976

4.923

552,487

819,886

3,342,461

. CARB Pollution Mapping Tool Maps Charts Data Help Group by - Facilities - Map Layers - Reset Maps ara Energy Coasta Aera Energy San Joagu asin (opt-in 2014) era Energy Ventura (niet Rocketdur Air Liquide El Segund Hydrogen Plant Air Liquide Large Industries US L.P. -Rodeo Hydrogen P

> CARB Pollution Mapping Tool (ver 1.1) questions? contact u

BAY AREA AIR QUALITY

Overall CalEnviroScreen scores are calculated from the cores for two groups of indicators: Pollution Burden and Population Characteristics

This map shows the combined Pollution Burden scores, which is made up of indicators from the Exposures and Environmental Effects components of the CalEnviroScreen model. Pollution burden represents the potential exposures to pollutants and the adverse environmental conditions caused by pollution.

To explore this map, zoom to a location or type an address in the search bar. Click on a census tract to learn more about the indicator data. The 12 Pollution Burden indicator maps can be viewed by clicking on the tabs across the top. Click on the Population Characteristics tab at the very top to access the 8 Population Characteristics maps.

A report with detailed description of indicators and nethodology and downloadable results are available at the CalEnviroScreen 3.0 website.



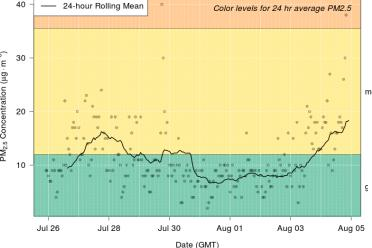


Demonstration of EBAM



E-BAM Data -> Air Advisories/Alerts





moderate



Air Quality Advisory for September 22-23, 2014

The Feather River Air Quality Management District Air Pollution Control Officer is issuing this Air Quality Advisory to notify the public of poor air quality conditions in Yuba and Stutter Countes due to widther smoke. The King Frei is still producing site amounts of the web within includes emissions of the particulate matter (PM2C). The District's portable air quality monitor (EBAM) located in Oregon House is currently incoming university (West of PM2C.

Air quality is forecast to be moderate in areas without smoke impacts, however local conditions may rapidly deteriorate and residents are advised to take precatations if they see or small smoke. Procesasts are precidenting the southerly winds will guart the smoke plaume towards. Nevaida later today, however currently the smoke plaume is migrating directly into the Sacramento Valley and towards 'Vaba and Sutter Counties, Areas may be intermittently impacted as the winds shift and temperatures change

The major air polutant of concern is PM2.5 however ozone may also be present. While all persons may experience varying degrees of symptoms, the more sensitive individuals, such as the young, aged and those with respiratory conditions are of greatest rules at a experiencing more agginvaled symptoms. At the unhealthy level everyone may begin to experience adverse health effects, which may include, bad are to limited to coupling, watery and they yees, and diffucult in breaking.

Particulate and ozone concentrations from the monitor in Yuba City can be viewed online at www.fragmd.org. Current air quality across California can be viewed at www.airnow.gov.

- Individuals who see or smell smoke should take the following actions to protect their health: Avoid voluntary outdoor activities if you can see or smell smoke, even if you're healthy
 Children, the elderly and people with respiratory or heart conditions should be particularly
- Cinclifer, the elosity and people with respiratory or near containons should be part careful to avoid exposure
 Stay indoors with doors and windows closed as much as possible Asthmatics should follow their asthma management plan
 Contact your doctor if you have symptoms of cough, shortness of breath, or other

- Similar your below in your how you below you below to be any structure of the set o

The very small particles in smoke can irritate the lungs of even healthy people, but are especially dangerous for seniors, children and those with lung and heart disease. For more information on health effects of smoke please with <u>they draws innov seniorise draws that more index</u>

Disposable particulate respirators found at hardware stores can be effective at reducing exposure to smoke particles as long as they seal closely to the wearer's face. Look for respirators that have two straps and have the works "NIOSH" and letter "P100" or NISS" printed on the filter material.

For additional information please visit www.fragmd.org or call the District office at (530) 634-7659

